DAIMLER





Automated Driving Applications and Technologies for Intelligent Vehicles

Dr. Markus Hahn Principal Engineer Environment Perception Daimler AG Classification and Localisation in Parking Scenarios

Aachen, Germany 28 June 2017




// Daimler Focus for Automated Parking



Trajectory Learning:

- Teach a trajectory to the car
- At least one teach drive
- Car builds its own map using onboard sensors
- After teaching, the car should be able to follow the trajectory on its own
- SLAM is useful
- Car needs to solve kidnapped robot
- Level 3 automation

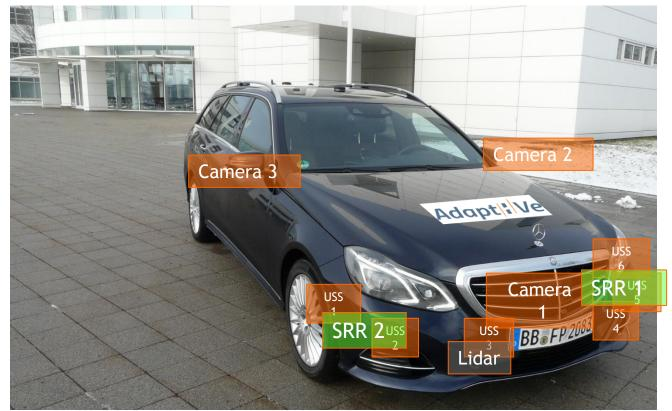


Automated Parking Garage Pilot (APGP):

- Map is given from parking garage operating company
- Map is in OSM format
- Mapping sensors are different from sensors in car
- Car needs to validate map
- No need for SLAM, but could be useful
- Car needs to solve kidnapped robot
- Level 3 automation



// Demonstrator and Sensors



// Radar Classification

Adapted Sensing

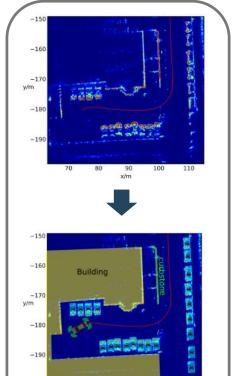





Cognitive Sensing


















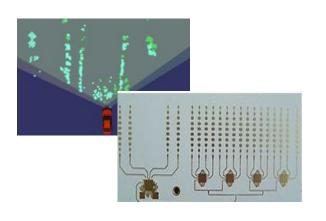







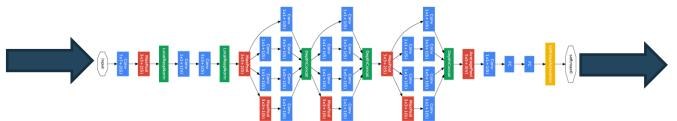
Probability of occupancy

// Radar Classification





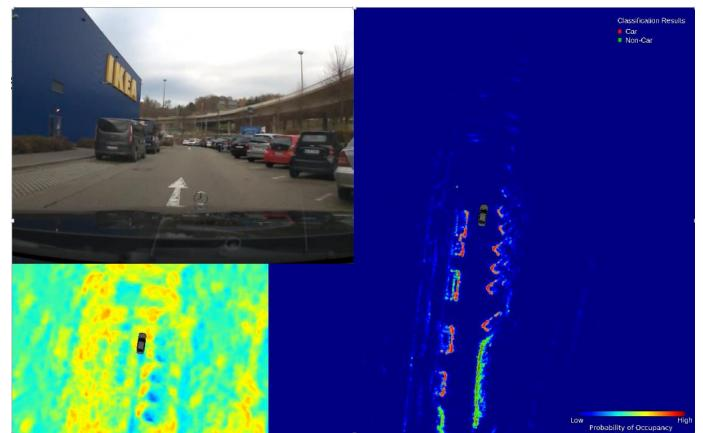









// Radar Classification





//Image Classification Surround View Cameras





//SLAM technologies for parking applications

...Grid-Maps, Landmarks, Semantic-Grids and Localization

Challenges



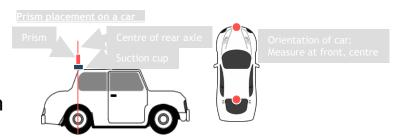


//Teaching an Environment



//Evalutaion of Localisation

- Tachymeter Leica MS50 as ground truth system
- Prisms are placed on car
- 16 environment sets
- 5 trajectories per environment set
- Environment set was changed during the drives:
 - Parked cars
 - Pedestrians
 - Garbage cans
- Cross validation with all trajectories of environment set







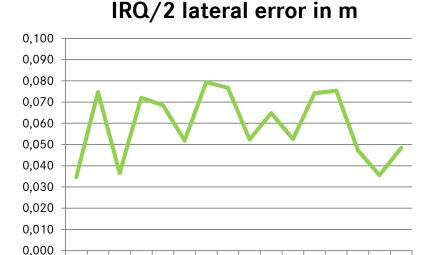


//Localisation: Current Results

Error in lateral direction along whole trajectory, around 400 drives



Median lateral error in m 0,100 0,080 0,060 0,040 0,020 0,000 E01E02E03E04E05E06E07E08E09E10E11E12E13E14E15E16 -0,020 -0.040-0.060-0,080 -0,100



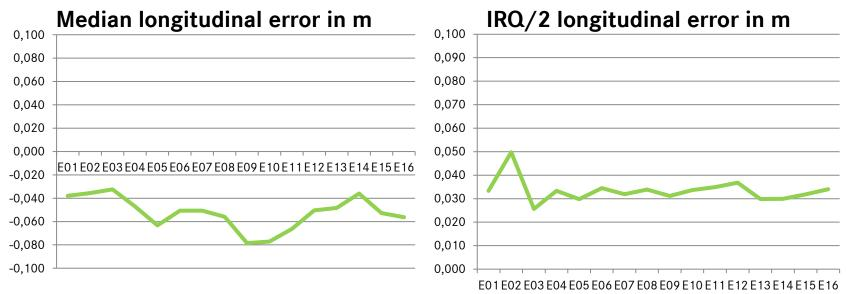
E01E02E03E04E05E06E07E08E09E10E11E12E13E14E15E16

IQR → interquartile range, measure of statistical dispersion, being equal to the difference between the upper and lower quartiles

//Localisation: Current Results

Error in longitudinal direction along whole trajectory, around 400 drives





IQR → interquartile range, measure of statistical dispersion, being equal to the difference between the upper and lower quartiles










































Automated Driving Applications and Technologies for Intelligent Vehicles

Thank you.

Dr. Markus Hahn markus.hahn@daimler.com

